Communal Open Space(COS)

Site Area 2990 m²

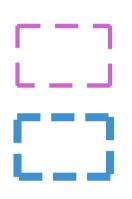
ADG Extract

Communal Open Space has a minimum area equal to 25% of the site.

ADG Requirement Minimum 25% of site area = 748 m²

DCP Requirement As per ADG requirement

Total Communal Open Space provided 1093 m² = 36% of site area Exceeds Minimum



Public Open Space - 911m²

Communal Open Space - 1093m²

Total Landscape



 $4689m^2 = 156\%$ of site area

Public Open Spaces - 54m²


Communal Open Space - 224m²

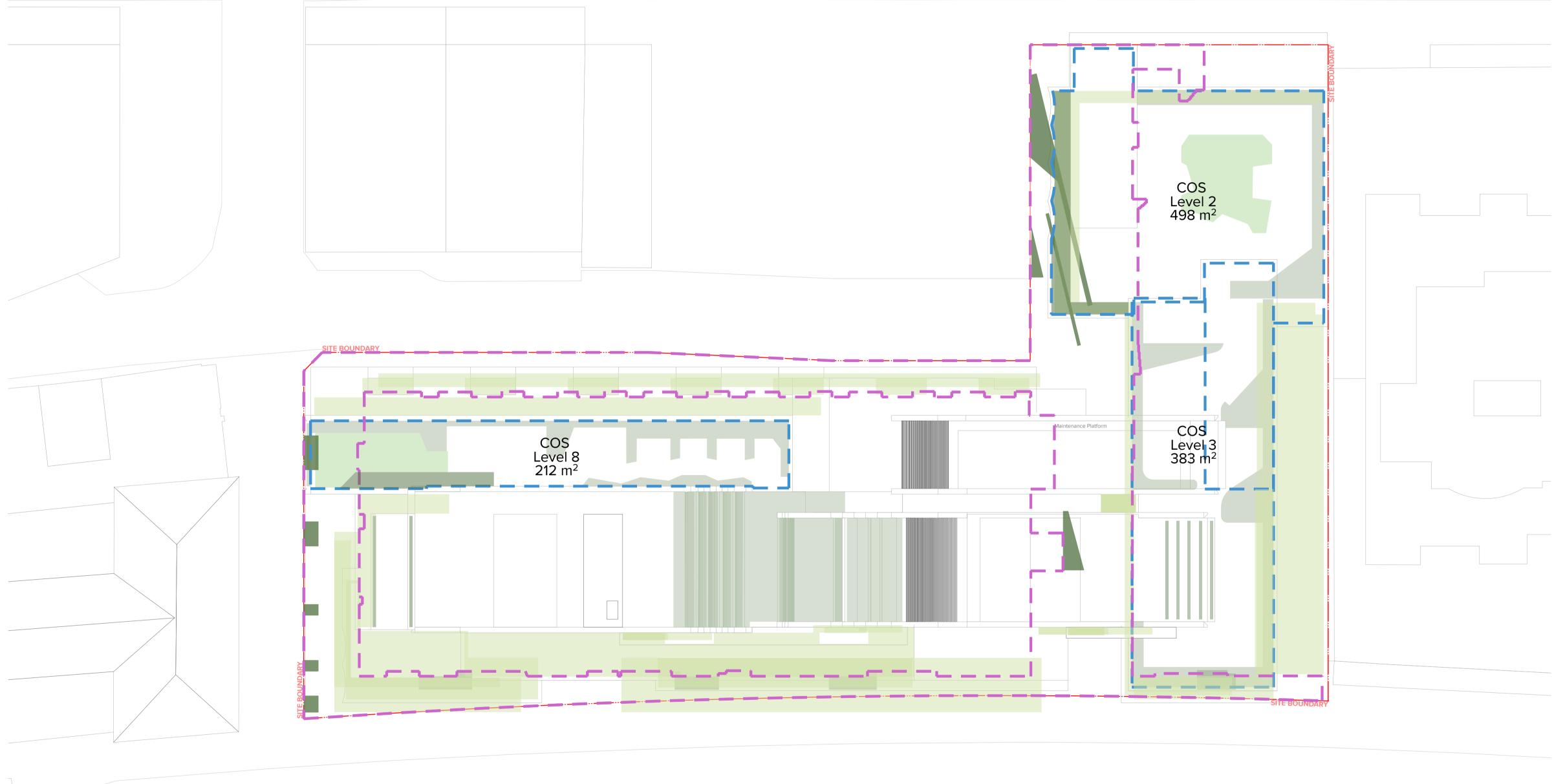
Rooftop (non-traffic-able) - 1088m²

Facade Elements (Vertical area) - 1079m²

Lawn - 80m²

THIS DRAWING IS COPYRIGHT © OF TURNER. NO REPRODUCTION WITHOUT PERMISSION. UNLESS NOTED OTHERWISE THIS DRAWING IS NOT FOR CONSTRUCTION. ALL DIMENSIONS AND LEVELS ARE TO BE CHECKED ON SITE PRIOR TO THE COMMENCEMENT OF WORK. INFORM TURNER OF ANY DISCREPANCIES FOR CLARIFICATION BEFORE PROCEEDING WITH WORK. DRAWINGS ARE NOT TO BE SCALED. USE ONLY FIGURED DIMENSIONS. REFER TO CONSULTANT DOCUMENTATION FOR FURTHER INFORMATION. DWG, IFC AND BIMX FILES ARE UNCONTROLLED DOCUMENTS AND ARE ISSUED FOR INFORMATION ONLY.





NOTES

RAWSON STREET

BEECROFT ROAD

Project Title Epping Central	Scale 1:200 @A1, 50%@A3	Project No. 20053	Drawn by AC,KN,YO,MP	North
59-77 Beecroft Road & 72 Rawson Street Epping NSW 2121 Australia	Status For Information	Dwg No. DA-730-001	DA01	
Drawing Title				
Landscape & Communal Space Diagrams				

TURNER

Level 7 **ONE** Oxford Street Darlinghurst NSW 2010 AUSTRALIA

T +61 2 8668 0000 F +61 2 8668 0088 turnerstudio.com.au